# COUNTY OF SAN MATEO

# Department of Public Works **BPAC Consultation** 2024 Road Project List Year end update

**Carter Choi Principal Civil Engineer Department of Public Works Engineering and Construction** 

October 17, 2024



## **Agenda**

- ❖ Projects in Design and Construction for 2024
- Questions



## **2024 Construction Projects**

- Canada Road Pavement Preservation Project Completed
- 2024 Road Oil Project Completed
- Middlefield Road Improvement Project Completed
- 2024 Pavement Preservation Project 60% Completed
- 16<sup>th</sup> Ave/ 8<sup>th</sup> Ave Reconstruction Project 40% Completed
- Santa Cruz/Alameda de las Pulgas Complete Street Project 10% Completed
- 2023 ADA Curb Ramp Project 5% Completed

## **2024 Design Projects**

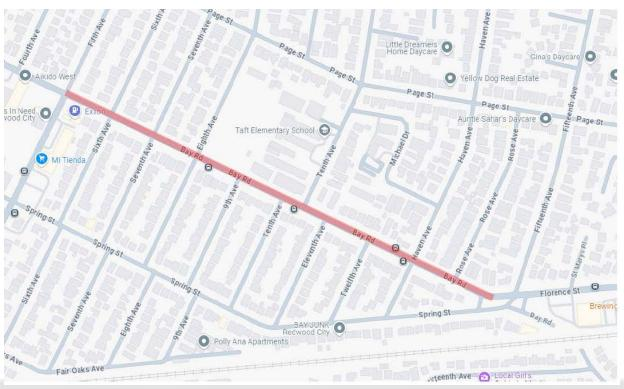
 Bay Road Complete Streets Rehab Project (OBAG 3) – early design phase



# Bay Road Complete Streets Rehab (OBAG 3) Project

## Location

The County of San Mateo, in partnership with the City of Redwood City, will design and construct the Project to increase safety for all road users who use or cross Bay Road. The Project limits are from 5th Avenue and 15th Avenue/Spring Street.





# Bay Road Complete Streets Rehab (OBAG 3) Project

## **About the Project**

The project will include:

- Pedestrian crossing improvements at key intersections (such as 8th and Haven Avenues)
- New facilities for bicyclists (Class 2 bike lanes or Class IV separated bikeways)
- Sidewalk, curb and gutter repairs including ADA-compliant curb ramps
- Bus stop amenities (e.g. shelters, seating) and bus pads
- New traffic control at the Bay/Spring/15th intersection
- Pavement rehabilitation
- Green infrastructure
- Public Works Department is working with Redwood City and C/CAG to finalize funding from MTC
- Design cannot start until funding is secured from MTC



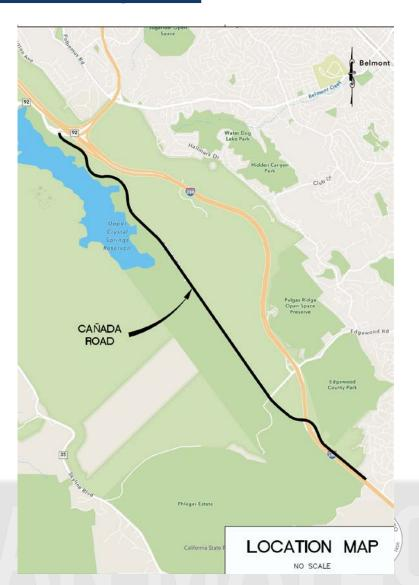
# Canada Road Pavement Preservation Project

### Location

Cañada Road from Highway 92 to County/ Town of Woodside Limits

### **About the Project**

Cañada Road Pavement Preservation Project includes pavement repair, micro surfacing, and traffic striping improvements between Highway 92 and the County/ Town of Woodside Limits near Palm Circle Road





## 2024 Road Oil Project





Example of chip seal project in 2022

### Location

Pescadero Area (Stage Rd, Pomponio Creek Rd, Portola State Park Rd and etc.)

### **About the Project**

The work to be done consists of placing emulsion oil for the chip sealing of various roads on the Coast side.



# **2024 Road Oil Project**

	А	В	С	D
1	Road Name	Start	End	
2	Meyn Road	S/R 1	End County Marker	
3	Stage Road	S/R 1	S/R 84	
4	Seaside School Road	Stage Road	End County Marker	
5	Stage Road	S/R 84	Pomponio Creek Road	
6	Pomponio Creek Road	Stage Road	End County Marker	
7	Stage Road	Pomponio Creek Rd	North Street	
8	Goulson Street	North Street	End County Marker	
9	Water Lane	Pescadero Creek Rd	End County Marker	
10	Canyon Road	Cloverdale Road	End County Marker	
11	Eden West Road	Cloverdale Road	End County Marker	
12	Jones Gulch Road	Pescadero Creek Rd	End County Marker	
13	Portola Sate Park Road	Alpine Road	End County Marker	



# Middlefield Road Improvement Project

### Location

North Fair Oaks

### **About the Project**

The Middlefield Road Improvement Project spans from Pacific Avenue to Fifth Avenue and includes buffered bike lanes, 35-ft tree spacing, bulb-outs at every street corner, Rectangular Rapid Flashing Beacons (RRFBs) at three intersections and 12-foot-wide sidewalks. The project also involves undergrounding all overhead utilities and incorporates public Wi-Fi and smart street enhancements.



# Middlefield Road Improvement Project







# Middlefield Road Improvement Project









## **2024 Pavement Preservation Project**

### Location

La Honda, Sky Londa, and District 7 Areas

### **About the Project**

The 2024 Pavement Preservation Project includes pavement repair, micro surfacing, slurry seal, restriping of pavement markings, and bicycle striping improvements of various streets in the unincorporated areas of San Mateo County.



## **2024 Pavement Preservation Project**

#### Exhibit A

#### List of Treatment Types by Street

#### Streamline Method of Bidding 2024 Construction Season

#### Exhibit A

#### List of Treatment Types by Street

#### Streamline Method of Bidding 2024 Construction Season

	Treatment	Road Name	Begin Location	End Location	Treatment	Road Name	Begin Location	End Location
	The Later Committee	Control of the said	The second section is		01 1 1 (0 1 1			
District	4				Sky Londa (Continued) Slurry Seal	Linwood Way	Skyline Boulevard	Blakewood Way
	Microsurface	Cañada Road	California State Route 92	Palm Circle Road	Slurry Seal	Morse Lane	Skyline Boulevard	Cul-De-Sac
	Microsurface	Edgewood Road	Cañada Road	0.1 Miles East Of Cañada Road	Slurry Seal	Seguoia Way	Skyline Boulevard	Cul-De-Sac
District		Edgewood Road	Callada Road	0.1 Wiles East Of Canada Road	_			Sky Londa Drive
District		Kinna Manatain Band	Staller Deutsternt	County Brown Inc.	Slurry Seal Slurry Seal	Sky Londa Drive Skyline Drive	Skyline Boulevard	Skyline Boulevard
	Microsurface	Kings Mountain Road	Skyline Boulevard	County Boundary	La Honda	Skyline Drive	Big Tree Way	Skyline Boulevard
	Microsurface	Portola Road	Sand Hill Road	Family Farm Drive		A. d	Carala Dalua	County Book
	Microsurface	Sand Hill Road	Junipero Serra Freeway	Portola Road	Slurry Seal	Autumn Street	Scenic Drive	Cuesta Real
	Microsurface	Lawler Ranch Road	Sand Hill Road	County Boundary	Slurry Seal	Beverly Drive	Cuesta Real	Scenic Drive Scenic Drive
District	8				Slurry Seal	Canada Vista Canada Vista	Cuesta Real	Canada Vista
	Cape Seal	Meyn Road	California State Route 1	County Boundary	Slurry Seal		Cuesta Real	
	Slurry Seal	County Road	Skyline Boulevard	Skyline Boulevard	Slurry Seal	Cuesta Real	Entrada Way	County Boundary
	Slurry Seal	Purisima Road (Skyline)	Comstock Road	County Boundary	Slurry Seal	Entrada Way	La Honda Road	Scenic Drive County Boundary Marker Northwest Of
	Slurry Seal	Comstock Road	Skyline Boulevard	Purisima Road	Slurry Seal	Escondido Drive	Recreation Drive	Escondido Place
	Slurry Seal	Forest View Road	Harkins Road	Cul-De-Sac	Slurry Seal	Escondido Place	Escondido Drive	Cul-De-Sac
	Slurry Seal	Harkins Road	Skyline Boulevard	Cul-De-Sac	Slurry Seal	Fernwood Drive	Laguna Drive	County Boundary
	Slurry Seal	Ware Road	Skyline Boulevard	County Boundary South West Of Old Ranch Road	Slurry Seal	Fir View	Woodland Vista	Scenic Drive
				William Control of the Control of th	Slurry Seal	Guardian Way	Redwood Drive	Play Bowl Drive
	Slurry Seal	Ridge Road	County Road	Redwood Springs Road	Slurry Seal	Judson Drive	Fir View	Cuesta Real
District					Slurry Seal	Laguna Drive	Entrada Way	County Boundary
D1 - 1 -	Cape Seal	Seaside School Road	Stage Road	County Boundary	Slurry Seal	Play Bowl Drive	Entrada Way	County Boundary
District		2011 10 11 11 11 11 11 11 11 11 11 11 11			Slurry Seal	Recreation Drive	Barrier At 11 Recreation Drive	Scenic Drive (East)
	Microsurface	Pescadero Creek Road	California State Route 84	Alpine Road	Slurry Seal	Redwood Drive	Laguna Drive	Pescadero Creek Road
	Cape Seal	Jones Gulch Road	Pescadero Creek Road	County Boundary	Slurry Seal	Scenic Drive	Entrada Way	Cuesta Real
	Cape Seal	Pomponio Creek Road	Stage Road	County Boundary	Slurry Seal	Sears Ranch Road	La Honda Road	County Boundary
	Cape Seal	Stage Road	California State Route 1	North Street	Slurry Seal	Sequoia Drive	Redwood Drive	County Boundary
	Cape Seal	Eden West Road	Cloverdale Road	County Boundary	Slurry Seal	Shelden Road	Redwood Drive	County Boundary
	Cape Seal	Canyon Road	Cloverdale Road	County Boundary	Slurry Seal	Ventura Avenue	Entrada Way	County Boundary
1297 9	Cape Seal	Portola State Park Road	Alpine Road	County Boundary	Slurry Seal	Woodland Vista	Cuesta Real	County Boundary
Sky Londa			Dearborn Park Road	Pescadero Creek Road	County Boundary			
	Slurry Seal	La Honda Road	2366 La Honda Road	119 La Honda Road	Slurry Seal			County Boundary
	Slurry Seal	Big Tree Road	Big Tree Road	County Boundary	Slurry Seal	Wurr Road	Pescadero Creek Road (West)	Pescadero Creek Road (East)
	Slurry Seal	Big Tree Way	Elk Tree Road	Big Tree Road	Slurry Seal	Loma Mar Avenue	Sylvan Way	Redwood Drive
	Slurry Seal	Blakewood Way	La Honda Road	County Boundary	Slurry Seal	Redwood Drive	Loma Mar Avenue	County Boundary Redwood Drive
	Slurry Seal	Bret Harte Way	Fremont Way	County Boundary	Slurry Seal	Sylvan Way	Pescadero Creek Road	Redwood Drive
	Slurry Seal	Chapman Road	Skyline Boulevard	Cul-De-Sac	Madera Lane, La Honda R	toad	52541 II I D 1/4DN	
	Slurry Seal	Elk Tree Road	Skyline Boulevard	Big Tree Way	Slurry Seal	La Honda Road	5354 La Honda Road (APN 082130110)	5350 La Honda Road (APN 082130090)
					Slurry Seal	Madera Lane	La Honda Road (West Intersection)	La Honda Road (East Intersection)
	Slurry Seal	Fremont Way	Sky Londa Drive	Cul-De-Sac	Pescadero			***************************************
					Cape Seal	Goulson Street	North Street	County Boundary North Of Pescadero Creek
					Cape Seal	Water Lane	Pescadero Creek Road	County Boundary
					Cupe Coul	Lane	aoro croun rioud	,



## **2024 Pavement Preservation Project**

- The roads in this Project were reviewed against the ATP, LRSP and other adopted plans recommendations:
  - County will incorporate elements into this Project such as bike sharrows, high visibility crosswalks, ADA curb ramps
  - Construction started in August 2024
- Anticipated construction completion in December 2024
  - Currently working on the sealing the roadway with striping and pavement markings to follow





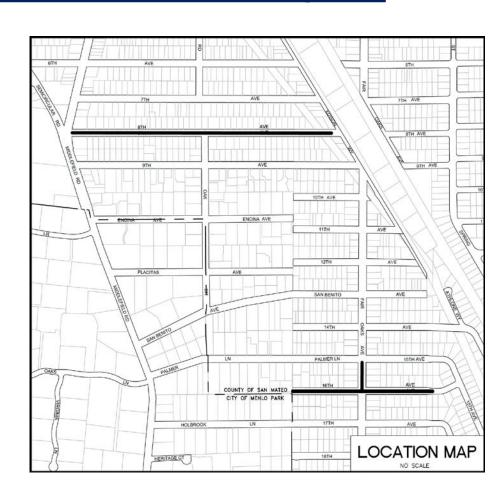
## 8th / 16th Reconstruction Project

## **Location (North Fair Oaks area)**

- 8th Ave from Middlefield Road to Edison Way
- 16th Ave from 15th Ave to Culdel-sac

## **About the Project**

- Project will consist of sanitary sewer improvement, roadway reconstruction, and concrete valley gutters
- No existing or proposed bikeways in this project





# 8<sup>th</sup> / 16<sup>th</sup> Reconstruction Project

- 16<sup>th</sup> Ave
  - Completed sewer replacement on 16<sup>th</sup> Ave
  - Finishing construction of valley gutter
- 8th Ave
  - Began sewer work



# 8<sup>th</sup> / 16<sup>th</sup> Reconstruction Project

- 16<sup>th</sup> Ave
- Drainage gallery and green infrastructure



# Santa Cruz/Alameda de las Pulgas Complete Street Project

### Location

West Menlo Park

### **About the Project**

The Project consists of reducing number of travel lanes by constructing bicycle and pedestrian improvements, new sidewalks, concrete islands, bulb-outs, curb ramps, installing new pavement markings, class 2 bike lanes, traffic signal modifications and updated pedestrian crossings.



# Santa Cruz/Alameda de las Pulgas Complete Street Project







## 2023 ADA Curb Ramp Project

### Location

West Menlo Park, Ladera, Alpine Road (Ladera) and Middlefield Road (between 5<sup>th</sup> and 8<sup>th</sup> Avenue)

### **About the Project**

The ADA Ramp program will evaluate and replace ADA ramps that were part of the 2023 and 2024 Pavement Preservation Projects



## **2023 ADA Curb Ramp Project**







## **Summary of Improvements for Bicycle Facilities**

Project	Bikeway	Striping/Pavement Markings Refreshed	
2024 Pavement	Class 2 Bike Lanes (Sandhill Road & Portola Road)	5.25 Lane-miles	
Preservation Project	Class 3 Bike Routes (Kings Mountain Road)	6.93 Lane-miles	
Canada Road Pavement Preservation Project	Class 2 Bike Lanes	10.9 Lane-mile	
Middlefield Road Improvement Project	Class 2 Bike Lanes	0.50 Lane-miles	



# **BPAC**

Comments and Thank you!

 Send comments to our Deputy Director of Public Works, Krzysztof Lisaj klisaj@smcgov.org



# COUNTY OF SAN MATEO

# QUESTIONS?

